



#### Water and Environment Centre, Sana'a University, Sana'a, Yemen

#### **MSc Programme on Integrated Water Resource Management**

**Module on Integrated Coastal Zone Management** 

# Management strategies and instruments Workbook



#### Henk Ritzema

ALTERRA/ILRI
Wageningen University and Research Centre
Wageningen, The Netherlands
February 2007

These lecture notes were prepared for teaching purposes only. The author does not assume responsibility for the accuracy or the completeness of the information enclosed herein. These notes or any part of thereof may not be reproduced or translated without the written permission of the author.

#### **SUMMARY**

Course MSc Programme on Integrated Water Resource Management

Module Integrated Coastal Zone Management

Subject Management strategies and instruments

Lecturer Ir. Henk Ritzema, Alterra-ILRI, Wageningen University and Research Centre,

Wageningen, The Netherlands

Study load Lectures 6 hours

Assignments 6 hours

Lecture notes This handbook and selected literature

Learning method • Lectures

Group assignments

Self-study

•

Learning Objectives Knowledge Understand which management strategies and instruments can

be used for the sustainable development of coastal zones in

Yemen

Skills Application of this knowledge in the group assignment leading to

a (discussion paper) on the role of IWRM in ICZM in Yemen

Attitude Awareness that ICZM is a complex process which needs a

careful and flexible approach.

Brief description of subject

The management strategies and instruments for integrated coastal zone management will be introduced. Coastal zone management is a complex process in which many stakeholders, often with conflicting interests, are involved. ICZM is a tool to create a mechanism for sustainable development of the coastal resources. This tool consists of a strategy and (master) plan for implementation, including environmental impact assessments to sustain development. The approach should be flexible as needs and functions are changing in time. The process to develop a management strategy and the instruments to implement this strategy involves a number of steps, i.e. preliminary investigations to define the problem(s) and needs; data collection; data analysis; dialogue with the stakeholders; followed by negotiations / consultations; writing the draft strategy and finalizing it. This is an iterative process, to optimize the outcomes it has to be repeated a number of times. Special attention will be on the challenges to make the development process more sustainable.

#### Contents

- Towards a strategy for integrated coastal zone management.
- Factors affecting the planning process of integrated coastal zone management.
- Implementation instruments and methods for integrated coastal zone management.
- Environmental impact assessments for integrated coastal zone management.

i

### **Contents**

1	Introduction	1
2	Towards a strategy for ICZM	3
3	Factors affecting the planning process of ICZM	5
3. 3. 3. 3. 3. 3.	2 Objectives	5 8 8 9
4	Implementation instruments and methods	12
4. 4. 4.	1 Master Plan	12 13 13
5	EIA for sustainable development of coastal zones	15
5.	1 Constraints in using EIA in ICZM practices 2 Towards more sustainable development	16
6 G	roup Assignment during the excursion	19
Refe	erences	20
Glos	ssary	21

#### 1 Introduction

## This series of lectures

The subject "management strategies and instruments for a sustainable development of coastal zones" is part of the Module "Integrated Coastal Zone Management" of the MSC Course "Integrated Water Resource Management". It addresses theme 4 of the module: sustainable development of coastal zones in Yemen.



In this series of lectures, the planning process of an integrated coastal zone management plan will be discussed. In Chapter 2 the planning process is briefly touched upon. In Chapter 3, the most important factors affecting this planning process are discussed. Followed in Chapter 4, with a discussion of the instruments and methods to implement a coastal zone management plan. Finally, in Chapter 5, to role Environmental Impact Assessments (EIA's) can play in a sustainable development of coastal areas is discussed.

#### **Objectives**

This series of lectures address the first and last two objectives of the module on ICZM, i.e. after the lectures course students should be able to:

- Know what the ICZM concept is about, what important ICZM issues in Yemen are and the role of the IWRM can play in the sustainable management of coastal zones in Yemen
- Be able to identify the user functions, forces and processes in the coastal zones of Yemen and how they cause pressure on the natural system;
- Apply the principles of IWRM to sustain development in the coastal zones of Yemen;
- Know which information is needed in ICZM and how to obtain this information by monitoring and research programs

# Purpose of this workbook

The purpose of this workbook is to guide the students through the relevant handbooks on which these lectures are based. For each subject the relevant sections of these handbooks are indicated and, where necessary, specific points are highlighted.

### Glossary

For the definitions of the technical terms and expressions used in this workbook, a glossary has been prepared.

#### **Assignments**

A number of assignments have been included. The assignments are part of the overall assignment for this module, i.e. writing a discussion paper on the role of IWRM in ICZM in Yemen describing the opportunities and limitations for

sustainable management for a specific sector (e.g. natural ecosystems, ecotourism, fisheries or aquaculture, agriculture, etc). The assignments will be made in groups; each group will select one of the major coastal zones in Yemen, i.e.:

- Tihama Coastal Zone, between the Western Highlands and the sea from the
  international border with Saudi Arabia about 400 km towards the south. The
  Tihama Coastal Zone is the main agricultural region in the country, water supply
  for irrigation comes from spate and base flow and groundwater abstraction.
- Tuban-Abyan Coastal Zone, situated 250 km along the Gulf of Aden between the escarpment of the Southern Mountains and the sea from Bab Al Mandab in the west to Shuqrah in the east.
- Ahwar-Maifa'ah and Al-Mukalla Coastal Zones extend over 400 km along the Gulf of Aden from Al Kabr in the west to Qusayir between the escarpment of the Southern Mountains and the sea.
- Al Ghaydah Coastal Zone is in the extreme east of the country. This region is the most arid and remote parts of the country and receives limited and infrequent recharge.
- Socotra. The Socotra archipelago is located in the north-western Indian Ocean, some 400 km south of the Arabian Peninsula. The archipelago consists of the main island of Socotra (3625km²) and three smaller islands, Abd Al Kuri, Samha and Darsa. The archipelago is considered a special conservation area of high importance.

#### Follow-up

After this series of lectures, a 1-week excursion will be organized to the coastal zones near Aden, where projects and organizations involved in coastal zone management will be visited. The students will make a special assignment during this excursion (Chapter 5).

### 2 Towards a strategy for ICZM

□ Self study Clark (1996): Chapter 1.5 Strategy planning, page 28-30

GWP (2006): Toolbox (available on CD-Rom)

#### Context

ICZM is a tool to create a mechanism for sustainable development of the coastal resources. In the chapter we will look how an ICZM programme is structured keeping in mind how we can apply the principles of IWRM to strengthen such a programme.

ICZM programme has three elements:

The development of an ICZM programme has three main elements: a strategy, (master) plan for implementation, and environmental impact assessments for the proposed activities/actions.

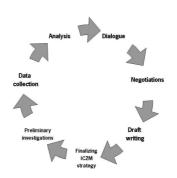
- Strategy
- Master plan
- EAl's



- The strategy planning is the process that explores options and develops an optimum strategy for a management program.
- The programme development results in a Master plan that defines options from human progress and recommends on governmental and private actions (sector plans)
- Environmental Impact assessments are used for prediction of a proposed project's effort on renewable coastal resources, biodiversity, and the quality of the human environment.

The development of a management strategy is a complex process in which many stakeholders, often conflicting interests, are involved. The process to develop a management strategy involves a number of steps, i.e. preliminary investigations to define the problem(s) and needs; data collection, including a review of policies; data analysis, including the formulation of (draft) goals and objectives; dialogue with the stakeholders; followed by negotiations / consultations; writing the draft strategy and finalizing it. This is an iterative process, to optimize the outcomes it has to be repeated a number of times.

Strategy planning is an iterative process



# Complex process

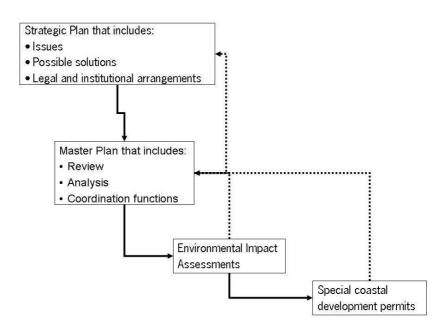
Developing an ICZM strategy is complex thus:

- Keep it simple
- Keep it politically and administrative viable
- Avoid unrealistic goals
- Avoid excessive complexity
- Provide a framework for coordination
- Keep it flexible

#### Remember

ICZM is a tool to create a mechanism for sustainable development of the coastal resources. An example of such a mechanism is given in the following figure:

ICZM is mechanism for sustainable development of the coastal resources



#### Be Flexible

The approach should be flexible as needs and functions are changing in time.

#### Question?

- Mention three similarities between IWRM and ICZM?
- Mention three differences between IWRM and ICZM?

#### Assignment

Use the GWP Toolbox to look up some ICZM planning activities in countries/regions with similar characteristics as Yemen

### 3 Factors affecting the planning process of ICZM

Self study

Clark (1996): Chapter 1.5 Strategy planning, page 28 – 51

#### Context

In this chapter, we will discuss the factors that affect the planning process of an ICZM plan. There are numerous factors, in this chapter they are only briefly touched upon. For a detailed explanation of these factors and their use, you should read specific literature on the subject or consult an expert in the particular field.

### 3.1 Setting

# **Definition of Coastal Zone**

A general accepted definition of a coastal area is (International Commission on Irrigation and Drainage, Working Group on Sustainable Development): The region where the tidal processes are capable of affecting man's activity or of being influenced by man. This roughly extends tidal areas between the following limits:

- On the seaward side, up to the limit of conventional construction or dredging activity (typically of the order of 30m water depth);
- On the landward side, up to the limit of the action of the sea, including all those areas that might be subject to flooding by seawater and up all estuaries and rivers to the tidal limit (the point where water levels are no longer influenced by tidal propagation).

#### Question?

What is the definition of the coastal zone in Yemen?

# Non-physical boundaries

Defining the physical boundaries is not enough, the setting has other dimensions. Ask yourself questions like:

- Is the emphasis national or regional?
- Who are the expected beneficiaries of the ICZM program, both social and economical?
- Can these beneficiaries fund the ICZM program?
- Who are the major proponents and opponents of the proposed ICZM programme?
- What are the natural hazards and how can an ICZM program help to overcome these hazards?

#### 3.2 Objectives

#### **Objectives**

Next, you have to define the objectives that have to be addresses in the strategy. Examples of objectives are:

- Maintain a high quality coastal environment
- Protect species diversity
- Conserve critical habitats
- Enhance critical ecological processes
- Control pollution
- Identify critical lands
- Identify land for development

- · Protect against natural hazards
- Restore damaged ecosystems
- Encourage participation
- · Provide planning guidance
- Provide development guidance

The first objective is very broad; it is an example of an overall objective. The other examples are specifying the overall objectives for a specific issue, user function or activity; these are so-called specific objectives.

#### Group Assignment

- List the overall and specific objectives for your region your group has selected.
- ii) Are there conflicting objectives?

#### 3.3 Data collection

Data collection can be a costly and time-consuming effort, thus start with collecting existing data and make sure that the data you are looking for should:

- Enhance the decision-making process
- Clearly depict the trade-offs between the present situation and an integrated approach
- Lead to the clearest and least ambiguous set of objectives and/or mandates for the implementing agency.

## Example of data collection

#### Examples are:

- Users of coastal areas and resources
- Coastal renewable resources
- Environmental impacts
- Upland effects
- Socio-economic effects
- Critical habitats
- Critical species
- · Resource problems, issues and conflicts
- Natural hazards
- Natural reserves

#### Question?

Can you mention a user function that is typical for Yemen?

#### **Example**

By analysing the various aspects of a user function, you can specify the data requirements. Let's take as an example drinking water supply.

User function: drinking water supply

# Data requirements for drinking water supply

**Resource**: which resources are used to get drinking water?

- Surface water: through dams water is diverted from a river.
- Groundwater: through wells groundwater is extracted from an aquifer.
- Sea water: through desalinization water extracted from the sea.

Note: this is only the first rough analysis. A second analysis will go into more detail: what type of river, what type of aquifer, etc.

#### Are these resources renewable?:

- Surface water: to a limited extend: rivers are fed by rainfall, which off course is renewable, but there is a maximum, depending on the rainfall and storage capacity behind the dam(s).
- Groundwater: to a limited extend: groundwater is also recharged by infiltrating rainfall, but there is a maximum, depending on the infiltration and transmitting capacity of the aquifer. Furthermore, and if too much groundwater is extracted salt-water intrusion will occur and the aquifer will be spoilt. through wells groundwater is extracted from an aquifer.
- Sea water: in principal unlimited.

#### **Environmental impacts:**

- Surface water: downstream less discharge in the river → drier conditions, salt-water intrusion, etc.
- Groundwater: lower groundwater tables → less capillary rise, less recharge to downstream aquifers → salt-water intrusion.
- Sea: disposal of brine

#### **Upland effects:**

- Surface water: indirect, the dam can have some upstream effects:
   e.g. waterlogging, weed growth, etc.
- Groundwater: lower groundwater levels
- Sea: none

#### Socio-economic effects:

- Surface water: drinking water is not the only users, other users are: agriculture, industry (process water), downstream (nature) areas, etc. Thus the competition for the water will increase.
- Groundwater: idem ditto.
- Sea: disposal of brine can affect fishing ground, aqua-culture, nature areas, etc.

#### Critical habitats & critical species:

- Surface water: downstream area will be depleted this certainly affects critical habitats and species.
- Groundwater: less recharge downstream areas → drier conditions
- Sea: disposal of brine can affect coral reefs, fishing ground, seagrass areas, etc.

#### Resource problems, issues and conflicts:

- Surface water: water conflicts between users
- Groundwater: water conflicts between users
- Sea: pollution conflicts

#### Natural hazards:

- Surface water: floods in the river, earthquakes can disturb the availability of water
- Groundwater: negligible
- Sea: storms can effect the intake

By analysis the specific needs for a user function in this way, you can better specify the data requirements. Depending on the objective/goal, this process

can be repeated to further specify the data requirements.

#### Group Assignment

Above some examples for data that have to be collected have been presented. Try to specify these examples for your region.

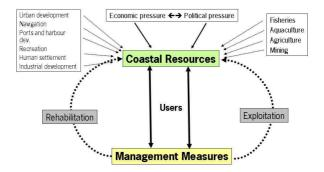
#### Group Assignment

- i) List the land and water resources requirements for all the user functions.
- ii) Are theses user functions conflicting?

### 3.4 Integration

## Pressure from all sides

To define the management measures is a complex process as many different stakeholders are involved; each stakeholder uses the resources on his/her own way. All these users put pressure on the coastal resources. On top of these user-specific pressures, there will be political and economic pressure for development. The management measures should, for all users, address the exploitation and rehabilitation of these resources in order to develop them in a sustainable way.



#### 3.5 Coordination

## Coordination is a must

As many stakeholders are involved in the development of an ICZM strategy, this strategy has to provide a framework for coordination. There will be always proponents and opponents of the proposed ICZM programme and if there is no coordination the dialogue and/or negotiations between the stakeholders will no materialize and the implementation of the proposed ICZM programme is likely to fail.

### 3.6 Institutional arrangements

ICZM requires involvement of all levels of government, i.e.:

- Local
- Provincial/district
- National/central

Sometimes, special institutional arrangements are made; in Yemen, for example, the Socotra Conservation Fund has been created for the Socotra Archipelago.

#### Socotra Conservation Fund

The Socotra Archipelago, a group of island in the Indian Ocean east of the Horn of Africa and owned by Yemen, is considered a special conservation area of high global importance (Zandri, 2003). To support conservation and sustainable development, the Socotra Conservation Fund (SCF) was established in 2002. SCF is a flexible, democratic and participatory organisation, owned and controlled by the membership through the General Assembly. The General Assembly is composed of eligible individuals and representatives of properly constituted, non-statutory organisations and community groups. A Management Committee, drawn from the General Assembly, administrators the organisation's activities. A non-voting Advisory Membership is open to other interested support organisations, including relevant statutory agencies and corporate bodies. The SCF was initiated by a partnership between the Environmental Protection Authority of YEMEN (EPA) and the United Nations Development Programme through its Global Environment Facility with support of the Governments of the Netherlands, Italy and Poland. For more information see: www.socotraisland.org

#### Question?

Why requires ICZM involvement of all government levels, even when you are only considering a regional ICZM plan?

# Group assignment

- List all government agencies involved in ICZM and describe their functions/roles.
- ii) Are they in line with each other or is there overlap, point of conflict?

#### Remember!!

The ICZM should be mandated → Legislation is needed !!!

#### 3.7 Incremental approach

#### Step by step

Developing an ICZM strategy is complex process; numerous stakeholders are involved; it should be flexible (do you remember why?), thus it is advisable to follow an incremental approach. Depending on the problems and needs, one or a combination of the following approaches can be selected:

- · Year by year
- Function by function
- · Resource by resource
- Issue by issue
- · Region by region

#### Group Assignment

For your region, describe how ICZM is done at present and whether an incremental approach is used?

### 3.8 Participation

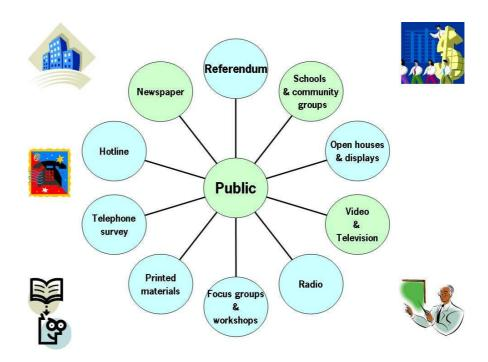
# Many stakeholders

To have a successful dialogue and negotiations to finalize the ICZM strategy and implantation programme, participation of all stakeholders has to be ensured. There are many tools to enhance participation. Not all stakeholders will response similar to these tools. Which tool(s) have to be selected depend on the



stakeholders. Government agencies needs a different approach compare to e.g. a fishery community. Some tools are needed to ensure active involvement and to avoid that stakeholder groups fall out, e.g. focus groups, community groups or even a referendum.

# Communication tools



#### 3.9 Capacity Building

#### Capacity building

Capacity building in ICZM should, like in IWRM, focuses on (GWP, 2003):

- Creating an enabling environment with appropriate policy and legal frameworks;
- Institutional development, including community participation, and;
- Human resources development and strengthening of management systems.

How this should be done, depends on the scope of the proposed ICZM plan, see e.g. the paper of Hong and Xue (2003), in which they describe the building of a training base of integrated coastal zone management in Xiamen Province in China.

#### Question?

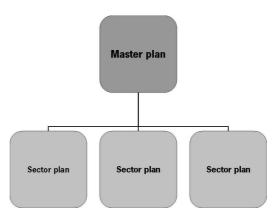
- i) How was the capacity building in the Xiamen ICZM programme organised?
- ii) At which levels the capacity building in this project was aiming and what were the main activities/components?
- iii) The authors are quite possible of the impact of the capacity building activities. Do they also discuss constraints or drawback during implementation? If so, how can these constraints be improved in future projects? If not, do you think this is truth/realistic?

### 4 Implementation instruments and methods

□ Self study Clark (1996): Chapter 1.6 Program development (page 51 – 62)

#### Context

After the strategy for a sustainable development of a coastal area has been finalized and agreed upon, a programme for the implementation has to be drafted. In general, such a programme consists of a master plan, which dictates the content, form and scope of the programme, and a number of more detailed sector plans.



#### 4.1 Master Plan

#### **Master Plan**

The Master Plan identifies options for development that are economically sound, socially just and that maintain the natural resource base. It recommends governmental and private actions, specifying:

- Jurisdiction
- Land use, protected areas, etc
- Regulatory program permits and reviews
- Environmental impact assessment
- Operational management
- Information services
- Reviews and evaluation

Most of these aspects have already been discussed in Chapter 3, in this chapter only some specific aspects related to the programme development will be addressed.

#### Question?

Is there a master plan for ICZM in the region you have selected for your assignments?

#### 4.2 (Re-)orientation and Jurisdiction

# Cooperation between organisations

ICZM aims to improve coordination between government agencies ad all levels and in new fields. Quite often, there is overlap in the existing activities and jurisdiction. If this is the case or if a new filed of activities is initiated, the legal

status of (some) of these authorities has to be reshaped. Alternatively a new organization can be created, see e.g. the Socotra Conservation Fund.

#### 4.3 Land use, protected areas, etc

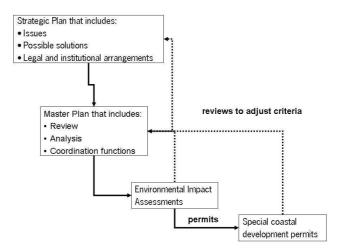
#### Land use

Land and water resources are often scarce and ecological sensitive, thus for further development priority setting and zoning is required. This also applies for protected, restoration and rehabilitation areas. Because the land and water resources are often scares, the demands will be exceed the resources, thus conflicts of interests are likely. In those cases, conflict management and enforcement are required.

#### 4.4 Regulatory program – permits and reviews

## permits & reviews

A major purpose of the ICZM programs is to review developments to determine the impacts on coastal resources and biodiversity. Based on these reviews, the criteria for projects can be changes, e.g. adjustment of the zoning criteria in the Master Plan or permit criteria based on the EIA.



Specific considerations for Environmental Impact Assessments in coastal areas will be discussed in Chapter 4.

#### 4.5 Operational management

# Operation management

An ICZM programme can be designed to fit into any government structure. It can range from a simple office within an existing governmental organization only for impact assessments for development project to separate organization responsible for a comprehensive, full-service program of economic development, conservation, education, and social well-being. But even in its most rudiment form it should have the following three elements:

- A central ICZM coordination office
- A project review/permit system
- Empowerment to ensure compliance with the program, its requirements,

guidelines and standards.

#### **Question?** Has the Socotra Conservation Fund these three elements?

#### Group Assignment

- i) Check if there is a master plan in the region your group has selected?
- ii) If so, has this master plan been used to specify development activities in various sectors?
- iii) Check whether this master plan and/or sector plans are in line with national government policies, e.g. in the field of agriculture, water use, environment, socio-economic developments, etc.

### 5 EIA for sustainable development of coastal zones

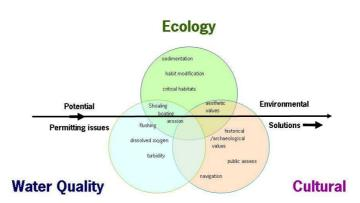
Beatley et al (2002): Chapter 9 – Creative Coastal Development: Building Sustainability along the Coast and Chapter 10 – Conclusions. Tiwi (2004): Chapter 8 – Recommendations to improve the coastal EIA

Lecture notes on Environmental Impact Assessment

#### Context

In this chapter we will discuss the specific elements of an Environmental Impact Assessment (EIA) to make coastal zone development more sustainable. EIA's has been extensively treated in the first semester of the course. In this chapter we will discuss the challenges to use EIA to make the coastal zone development in Yemen more sustainable.

Finding a balance between resources and use



#### 5.1 Constraints in using EIA in ICZM practices

A analysis of a ICZM project in Indonesia showed that there were some constraints in using EIA's, i.e.:

Limited availability of important data: EIA guidelines provide limited details on indicators of specific marine/coastal aspects

- Limited information sharing: no methodology to share information between offices at local, provincial and central level and lack of communication with the consultants
- **Deficiencies in the EIA to use environmental information**: limited possibilities to revise EIA processes, emphasis on qualitative rather than quantitative analysis.
- **Poor information management**: lack of availability of local information, fragmented responsibilities, lack of research and investigations
- Lack of empowerment of the participating stakeholders: stakeholders
  were mainly used to provide data and not to participate in the analysis and
  decision-making process
- Limitations faced by the stakeholders: results and findings were presented in such a way that there were practically inaccessible for stakeholders, both in writing and during meetings ("technical/expert"

Constraints in using EIA in ICZM practices

language), distance restricted communication, etc.

It is obvious that most of these constraints are not specific for coastal areas, but still it is good to look at the recommendations:

#### How to improve EIA ?

- The use of specific marine/coastal environmental information and stakeholder participation greatly improved the EIA's as a management tool for ICZM.
- An Information System greatly improved the understanding of the coastal processes and availability of information for the various stakeholders. For example, the information system provides the district government with integrated environmental information on selected coastal and marine aspects on sea grass, fishery, coral reef and birds as selected parameters for environmental monitoring.

#### 5.2 Towards more sustainable development

Sustainable development does not mean *no* growth, it means *not wasting* resources. The resources should be used in an efficient way, the degradation of renewable resources should be reversed and implementing strategies for the sustainable use of land, water, biological and genetic resources, and energy should be developed. This can be gone using the following principles (after Beatley et al, 2002):

- Minimize the amount of water, energy, and other resources needed for development
- Incorporate renewable energy
- Use local building materials and materials obtained from sustainable management resources
- Minimize waste during construction and operation; recycle and use previously used building materials
- Build compactly and conserve as much coastal land as possible: cluster away from wetlands, beaches, and other sensitive areas like coral reefs, sea grass areas, etc.
- Locate new developments in close proximity to public transit, to town centres and resident areas; discourage use of cars
- Choose in-town locations over rural or exurban sites; look for opportunities to strengthen and revitalize existing coastal cities and towns
- Minimize the embodied energy of structure, i.e. the energy necessary to produce the materials for building, but also the energy to operate the buildings
- Look for infill sites and opportunities to reuse the built environment before developing unspoiled locations
- Design and built to last: durability and quality should be favoured over short-term profit
- View every project as an opportunity to restore and rehabilitate damaged coastal ecosystems
- Protect trees, vegetation, and existing elements of the natural landscape (e.g. terraces)
- Reduce impervious surfaces and maintain the natural hydrology of the landscape
- Avoid hazardous coastal locations, such as floodplains, and high erosion zones
- Strive to make projects affordable and create economically and ethnically

# Sustainability principles

- diverse neighbourhoods and communities
- Design projects through an inclusive, participatory process; affects stakeholders should be consulted and have the opportunities to influence developments
- Incorporate features that educate future residents about ecological sustainability; make visible the natural processes on which we all rely
- Search for designs that harmoniously blend projects into the natural and cultural landscape; design and build to strengthen sense of place
- Incorporate design elements that strengthen connections for others and the broader community; discourage developments that separate and isolate from the broader community.

#### Your challenge

This is a long list of principles, some look quite ambiguous, but most of them can be incorporate, one way or the other, in the existing practices. It is a long way to go, but it is your challenge to do this.

#### Group Assignment

For each of these principles, give (practical) examples how these principles have been used in your coastal region and if they have not been applied, give examples how it could have been done.

### 5.3 Indicators for coastal sustainability

The challenge is to build these principles in the EIA process. The best way to do this is to develop indicators for coastal sustainability. Examples are (after Beatley et al 2002):

#### Land and Development

- · Percentage of coastline urbanized
- · Amount of agricultural land developed per year
- Amount or percentage of development occurring on coastal infill
- Extend of farmland or rural land lost each year and over time

# Indicators for sustainability

#### Water

- Extend of fishable and swimmable water; changes in water quality over time
- Extent of pervious and impervious surfaces; changes in pervious and impervious cover

#### **Hazard Exposure**

- Number of structures within 60-year erosion zone
- Number of unelevated structures in floodplain

#### Air

Number of days in violation with clean air criteria

#### Wetlands

- Acreage of coastal wetlands converted, each year and over time
- Acreage of existing and protected wetlands

#### **Natural Habitat**

- Change in natural habitats
- Extent and status of endangered species
- Extent and status of biodiversity hot pots

#### **Fisheries and Marine Resources**

- Health of coral reefs, sea grasses, and other marine habitats
- Status and condition of local and regional fisheries
- Number of oil spills
- Number of waste water outlets

#### **Equity and Affordability**

- Housing affordability measures
- · Unemployment rates in coastal zone

#### **Recreation and Coastal Access**

- Number of beach access points (per shoreline kilometre and/or per capita)
- Acreage of public beach

#### **Energy and Resource Use**

- Water consumption (per capita and/or per resource: surface water, groundwater and/or sea water)
- Energy consumption (per capita)
- Renewable energy consumption (per capita)
- Recycling rate
- Solid waste generated per year
- Number of treatment plants with tertiary and advanced treatment

#### **Transportation and Mobility**

Modal share for walking, public and private transport

#### Group Assignment

Select an indicator related to IWRM and quantify this indicator so that it can be used in ICZM

A performance indicator should be (Bos et al 2007):

- Science based. An indicator should be based on theoretical or empirically quantified, statistically tested, causal model of that pat of the process it described.
- Reproducible. The data needed to quantify the performance indicator must be measurable with available technology, reproducible and verifiable.
- **Transparent.** Performance indicators should be transparent to the customers of the product.
- Manageable. This requirement for an indicator is particularly important as implementation is the ultimate goal. Particularly for routine management, performance indicators should be technically feasible, and easily used by policy makers, assessing staff and by other stakeholders given their level of skill and motivation.
- Cost-effective. The cost of using indicators in terms of finances, equipment, and human resources, should be well within the stakeholders' income and monitoring budget

### 6 Group Assignment during the excursion

Group Assignment during the excursion During the excursion to Aden, we will visit, among other,

- (1) Environmental Protection Authority in Aden
- (2) Local Government Council
- (3) Marine Science Centre
- (4) Al-Heswa Desalination Plant, and
- (5) Aden Refinery.

Make 5 groups and let each group select one of these organizations.

Each group makes a brief report of the visit to the organization, with special emphasis on the following:

- Which are the main user functions of this organisation?
- What are the resources that are used by the organisation to carry out its activities?
- Are there other users that use the same resources?
- Are there conflicts of interest?
- Does the organization incorporate sustainable development principles in its activities? If so, describe how this is done.
- Have these activities been subject to an EIA?
- Were these EIA specifically focus on coastal zones and if so, what kind of indicators were used that are specific for coastal zone development?
- Mention three strong points related to sustainable management practices used/developed by this organization that you think can be used by other organizations/projects.
- Make three recommendations how this organization can enhance their sustainable management practices.

#### References

Management, 2<sup>nd</sup> edition, Island Press, Washington, USA, 329 p.

Bos, M.G., H. van den Bosch, H. Diemont, H. van Keulen, J. Lahr, G. Meijering and A. Verhagen. 2007. Quantifying the sustainability of agriculture. Springer, Irrig Drainage Syst: DOI 10.1007/s10795-006-9014-y

Bos, M.G., M.A. Burton, D.J. Molden, 2005. Irrigation and drainage performance assessment – practical guidelines. CABI Publ., UK, 158 p.

Clark, J.R. 1996. Coastal Zone Management Handbook. CRC Press, Boca Raton, Florida, USA, 694p.

Dauvin, J.C. 2005. Expertise in coastal zone environmental impact Assessments. Correspondence in Marine Pollution Bulletin 50 (2005) 107–110

Global Water Partnership. 2006. IWRM Resources CD. http://www.gwptoolbox.org.

Global Water Partnership. 2003. Sharing knowledge for equitable, efficient and sustainable water resources management. In: Tool Box Integrated Water Resources Management. CD-Rom, and Cap-Net, July 2006. Up-to-date versions of the toolbox and e-library are available on the internet, <a href="http://www.gwptoolbox.org">http://www.gwptoolbox.org</a>.

Murray-Rust, D.H. and Snellen, W.B., 1993. *Irrigation System Performance Assessment and Diagnosis*. Joint IIMI/ILRI/IHEE publication. International Irrigation Management Institute, Colombo, Sri Lanka.

Tiwi, D.A. 2004. Improving environmental impact assessment for better integrated coastal zone management. PhD Thesis, Unesco-IHE, The Netherlands, 234p.

United Nations Environmental Programme. 1999. Conceptual Framework and Planning Guidelines for Integrated Coastal Area and River Basin Management, Split, Priority Programme, 79 p.

Zandri, E., 2003. Saving Socotra – the treasure island of Yemen. Socotra Conservation and Development Programme, UNDP/EPA/GEF/UNOPS, Yemen, 49p.

### **Glossary**

- Competent Authority: sector of government responsible for requiring EIA (Tiwi, 2004)
- Coastal EIA: environmental impact assessment for development activities in the coastal area (Tiwi, 2004)
- **Coastal monitoring**: monitoring of selected environmental parameters and indicators to determine quality of the coastal and marine components (Tiwi, 2004)
- **Coastal zone**: the region where the tidal processes are capable of affecting man's activity or of being influenced by man (International Commission on Irrigation and Drainage, Working Group on Sustainable Development)
- **Consultant**: group of experts that on behalf of the proponent conducts the compilation of EIS (Tiwi, 2004)
- **Criterion**: a range of an indicator used to classify the indicator value in an acceptable and/or non-acceptable range (International Commission on Irrigation and Drainage, Working Group on Sustainable Development)
- **Environmental effect**: a specific change in the environment caused by an existing or proposed development (Tiwi, 2004)
- **Environmental impact assessment (EIA)**: a planning tool for identifying, predicting, evaluating, and mitigating the bio-physical, social, and other relevant effects of proposed development activities, to support the decision-making process (after Tiwi, 2004)
- **Environmental Impact Statement (EIS)**: a report as a product of the EIA process containing a detailed and in-depth research on the significant impacts of a proposed development plan (Tiwi, 2004)
- **Environmental information**: information as listed in the EIA that represents environmental components: each component consists of several parameters, and each parameter consists of indicators (Tiwi, 2004)
- Indicator: see performance indicator
- Integrated Coastal Zone Management: a process of governance for coastal and marine areas in order to optimise benefits form the coastal zone development and coastal resource management, and to minimise negative effects of such activities on the coastal resources and environment (Tiwi, 2004)
- **Institutional capacity in EIA**: sufficient capacity of district government on information management, on stakeholder participation, and to conduct the scoping and EIS review meetings (Tiwi, 2004)
- **Marine information**: environmental information related to the physical and biological components of the marine area (Tiwi, 2004)
- **Mitigation measures**: measures to prevent and limit the negative impacts of the proposed development (Tiwi, 2004)
- **Monitoring measures**: measures for regular data collection to assess the environmental changes caused by impacts of a proposed development (Tiwi, 2004)

- **Objective**: a broad goal that reflects the overall purpose of the irrigation or drainage system or the sector within the irrigation and drainage system falls. Typically, objectives are not precise, exemplified by such phrases as crop diversification, equity, adequacy, or sustainability (Murray-Rust and Snellen, 1993).
- **Parameter:** a quantitative or qualitative value of measurement or observation (ICID Working Group on Drainage)
- Proponent: owner of the proposed development activity or plan subject to EIA (Tiwi, 2004)
- **Performance assessment**: the systematic observation, documentation and interpretation of activities related to agricultural water management with the objective of continuous improvement (after Bos et al 2005).
- **Performance indicator**: A (dimensionless) indicator whose ratio includes both an actual value and an intended (target or critical) value of data on the considered key parameter.
- **Target**: a specific value of something, e.g. an objective that can be measured: it provides information on a desired condition that should be met if an objective is to be fulfilled (Murray-Rust and Snellen, 1993).
- **Quality of EIS**: quality of environmental information as described in the EIS based on review criteria (LEE, 2000)
- **Scoping**: the process prior to the impact assessment to identify potential effects of a development via interconnections with other existing or proposed activities (Tiwi, 2004)
- **Sectoral management**: management of land and sea areas based on sector of activities, such as fishery, transportation, agriculture, etc. (Tiwi, 2004)
- **Stakeholder**: people and institutions who have a direct and indirect interest in the proposed development and its possible impacts (Tiwi, 2004)
- **Stakeholder participation in EIA**: the active involvement and participation of the stakeholders in decision-making in all stages of the EIA process (Tiwi, 2004)
- **Stakeholder participation in ICZM**: process of involving stakeholders in decision-making in the ICZM process in order to foster sustainable development of a coastal zone (Tiwi, 2004)
- **Stakeholder participation measures**: measures to improve stakeholder participation including measures to identify stakeholders, to raise participation awareness, to disseminate information and to invite input (Tiwi, 2004)
- **Technical team**: a review team of EIA experts in various fields set-up by the EIA commission to implement the reviews of the EIS (Tiwi, 2004)